Juvenile Coho Salmon distribution, movement, and habitat use in the Big Lake Drainage, AK



Jon Gerken Josh Ashline Catherine Bradley Suresh Andrew Sethi

U.S. Fish and Wildlife Service, Alaska



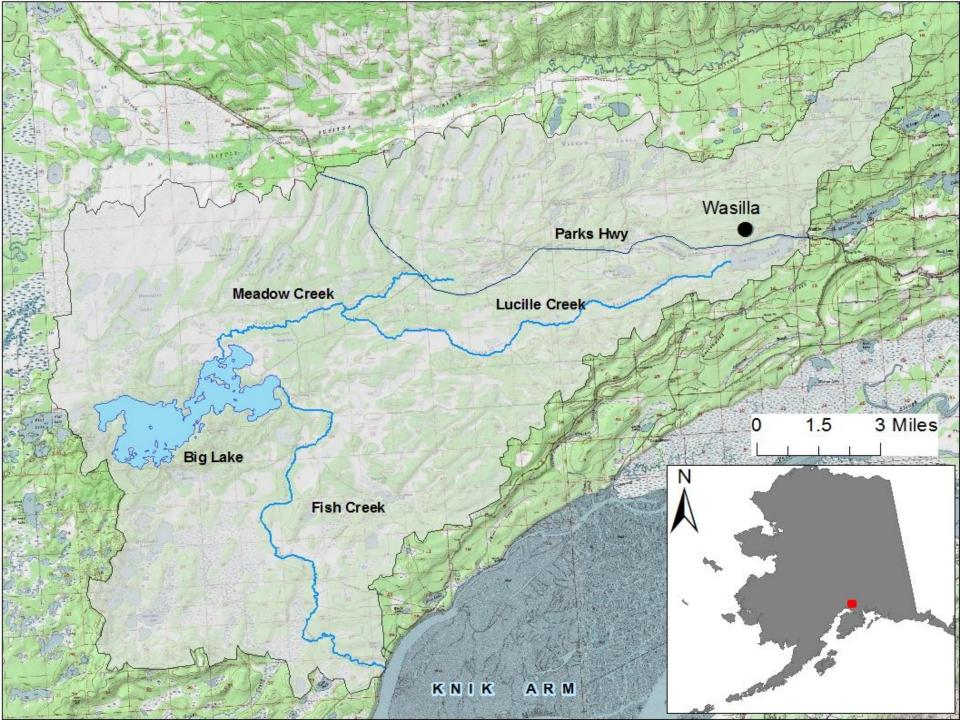
Outline

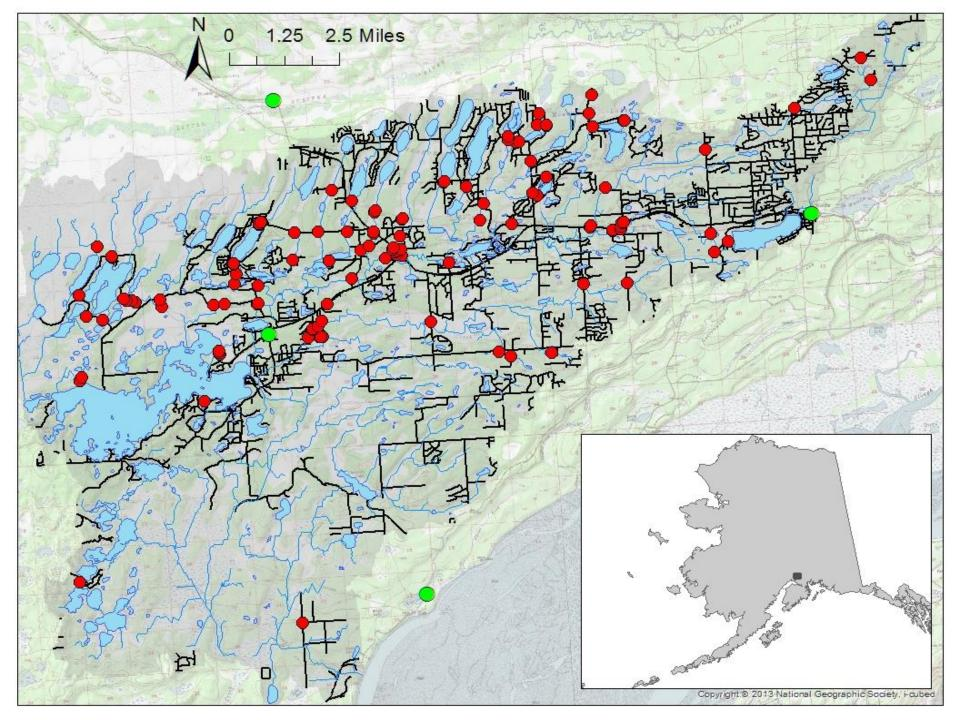
Background: fish passage issues in the Big Lake area

Juvenile Coho summer habitat use

Juvenile Coho movement patterns

Conclusions about Coho ecology and fish passage barriers





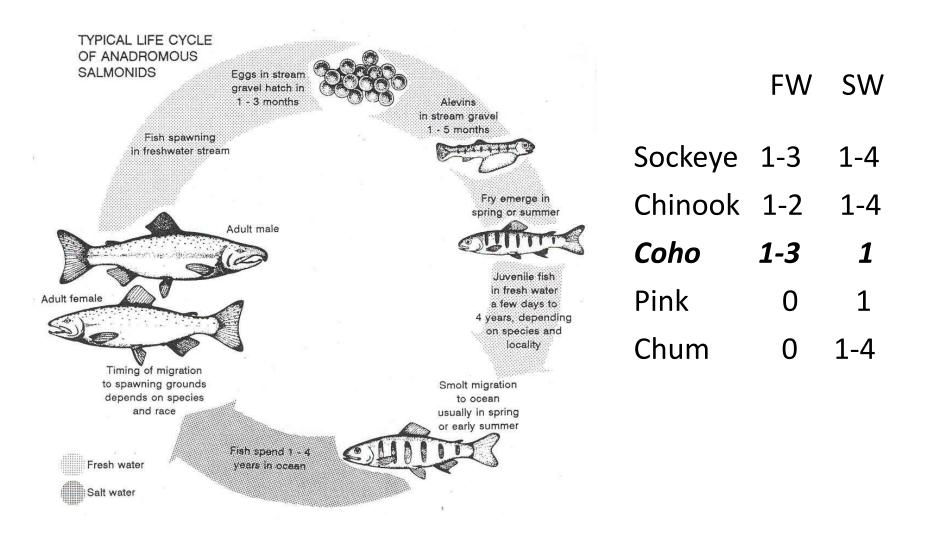


Culverts pose a threat to salmon habitat by blocking passage and fragmenting habitat.

Culverts are expensive to restore.

To be effective, we need information to prioritize which culverts to restore.

Pacific salmon freshwater life history



Fish passage barriers can affect life history strategies



lake side view

outlet side view

Behold: Cohokanee



sexually mature male (216mm), Aug 2015

sexually mature **female** (200mm+), Aug 2015

Outline

Background: fish passage issues in the Big Lake area

Juvenile Coho summer habitat use

Juvenile Coho movement patterns

Conclusions about Coho ecology and fish passage barriers

Summer rearing habitat use

Methods Sampling in Meadow Creek and Fish Creek drainages, 2012 and 2013

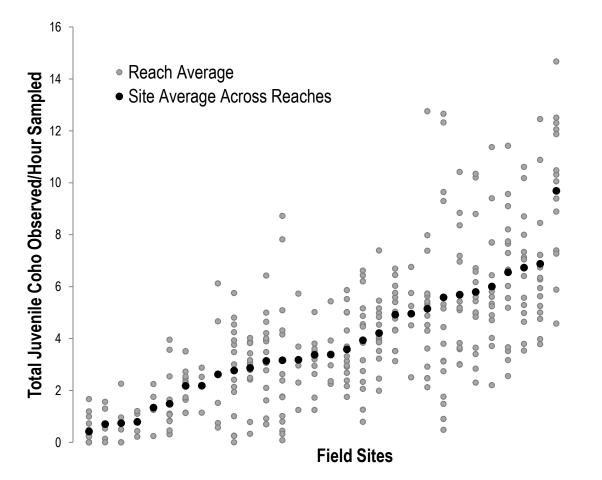
Minnow trapping, habitat surveys, fancy GLMM regression

Habitat characteristics

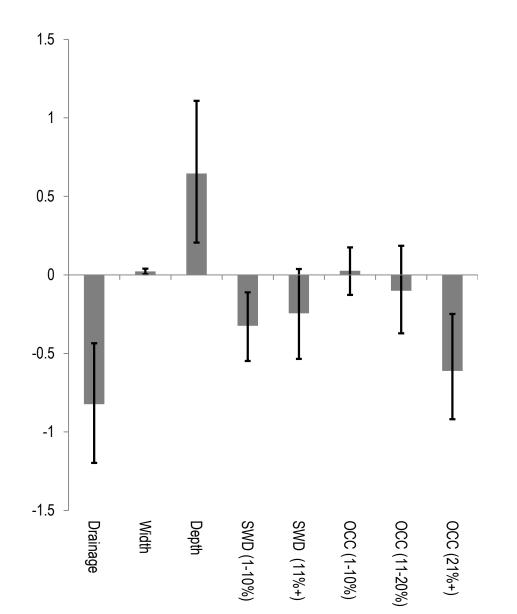
- Wetted width
- Depth
- Substrate composition
- Hydrologic flow characteristics
- Frequency of deep pools and undercut banks
- Instream vegetation, woody debris, canopy cover



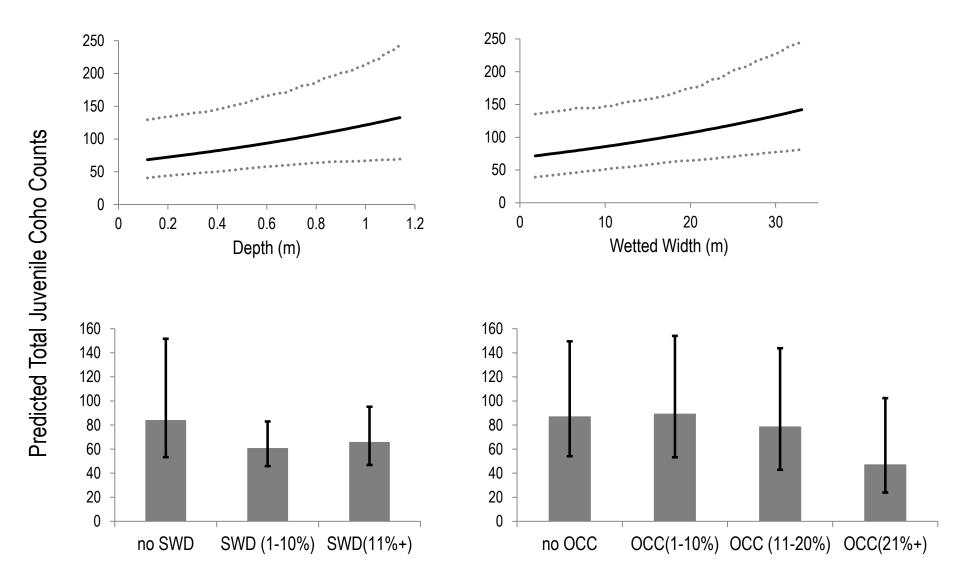
Over 17,000 coho sampled June-Oct, averaging 3.8 fish/sampling hour



AIC top model parameter estimates



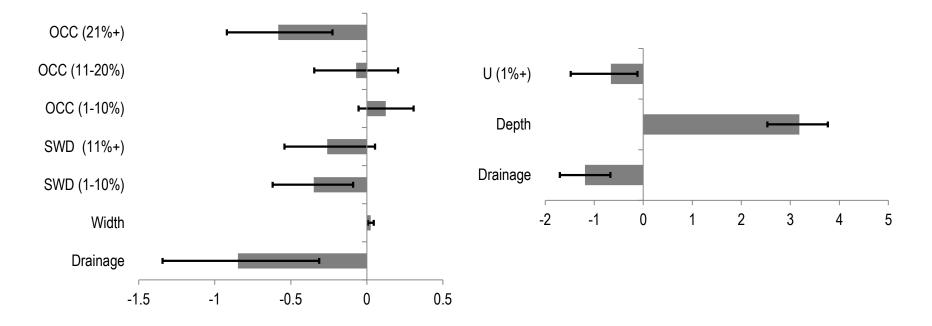
Specific habitat condition effects



Does age matter? Yes.

Young-of-the-Year





- YOY fish made up >80% of fish sampled; similar model to pooled cohort data but depth is not significant.
- Depth was the most significant predictor of Aged 1+ juveniles

- Juvenile coho preferred wider, deeper, reaches. Fish were less prevalent in smaller, wooded and shady reaches.
- Habitat preference segregated by age cohort with young of year preferring the shallower reaches, and the 1+ fish deeper reaches and pools.
- Substantial differences in fish abundances across drainages (Fish Creek is truly fishy).

Outline

Background: fish passage issues in the Big Lake area

Juvenile Coho distribution and habitat use

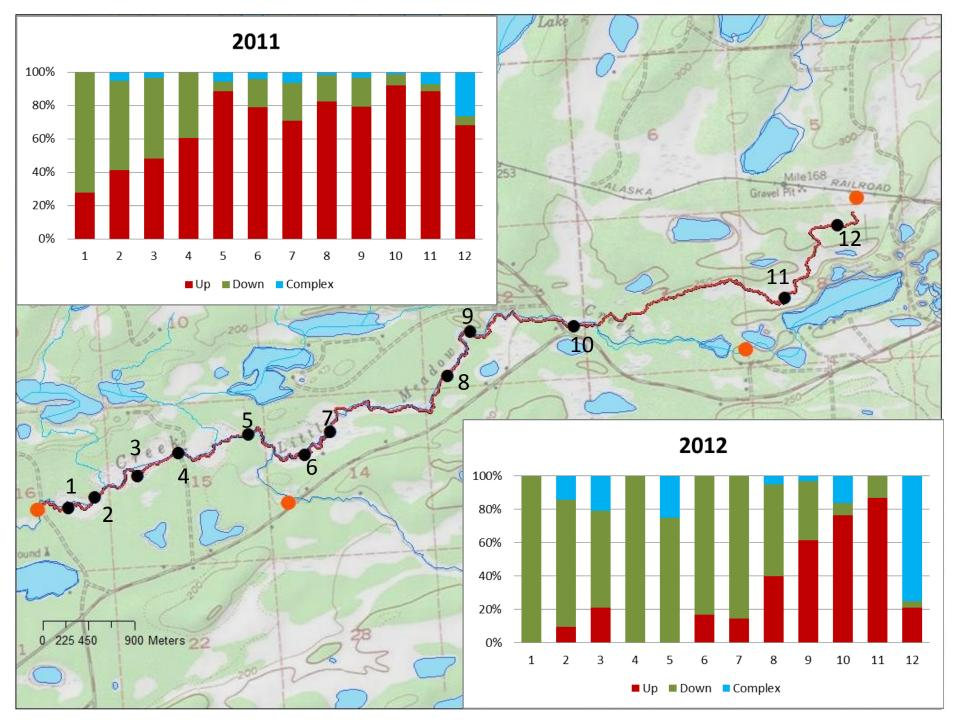
Juvenile Coho movement patterns

Conclusions about Coho ecology and fish passage barriers

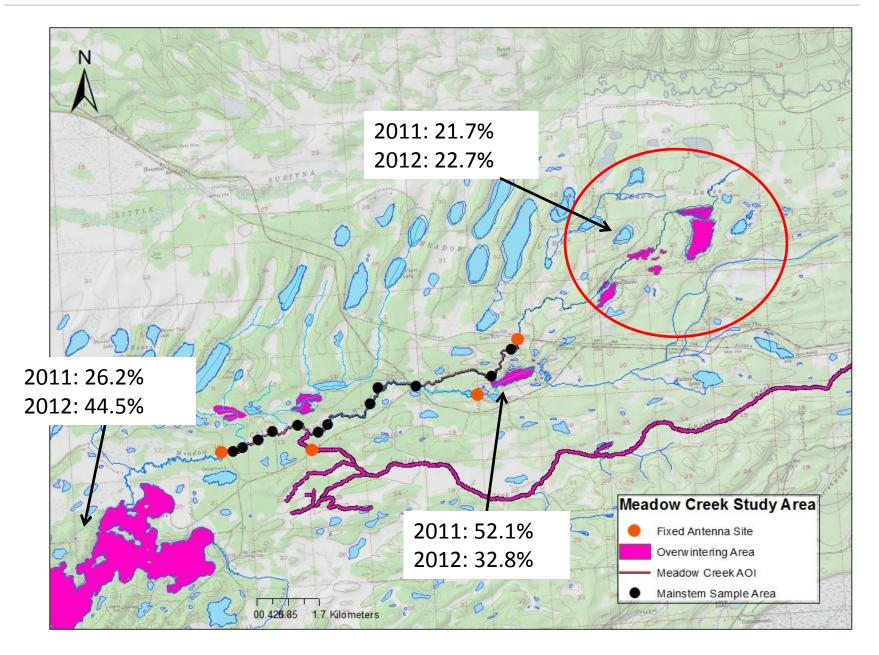
Juvenile coho movement patterns

PIT tagging, antennae arrays, and mobile tracking (trapping) 2012-2013

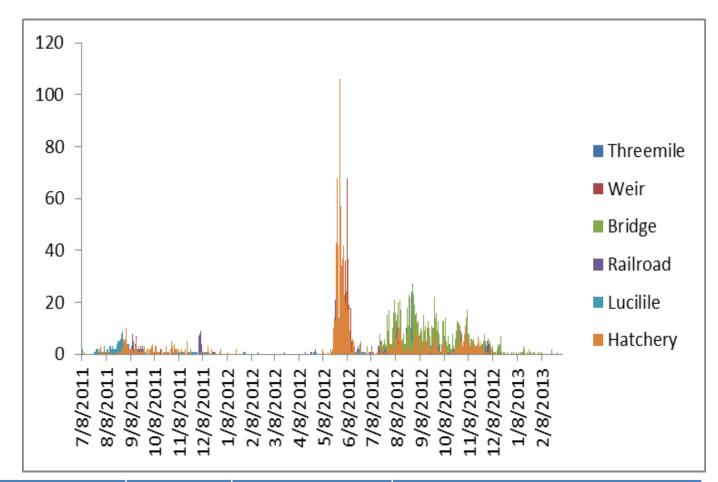




Juvenile coho overwinter selection



Juvenile coho migration waves



Year	Big Lake	Blodgett Lake	Upper Meadow Creek***
2011	9/30	9/16	9/23
2012	9/19	8/29	9/1
Difference	11	18	22

- Directional movement appears related to summer rearing location
- Majority of tagged individuals move directly to one of three overwintering areas
- Arrival timing is variable between overwintering areas and years

Outline

Background: fish passage issues in the Big Lake area

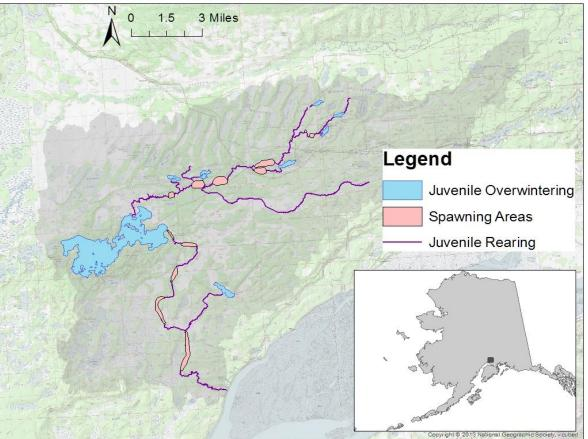
Juvenile Coho distribution and habitat use

Juvenile Coho movement patterns

Conclusions about Coho ecology and fish passage barriers

Summary conclusions

- Juvenile coho salmon exhibit extensive and synchronized migrations.
- Mainstem environment = rearing (wider, deeper, open reaches preferred), Tributaries = important movement corridors, Lakes = overwintering.
- Culvert design should account for year round passage.
- Select culverts are significant barriers and fragmenting important habitats.



Thank you. suresh_sethi@fws.gov

USFWS, ADFG, AK Sustainable Salmon Fund, Mat-Su private land owners, field crews, APU (FAST lab), many others...







F.A.S.T. lab



Data Analysis

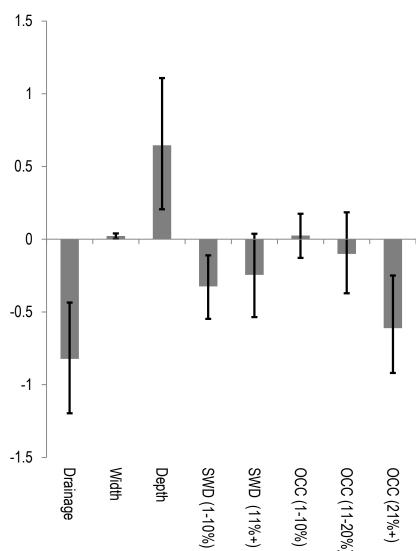
Poisson GLMM regressing total coho counts against habitat variables, environment, and drainage

Random effect for field site, an observationlevel random effect, and an offset term to account for the time spent at each field site included in the model

Model selection based on marginal AIC and relative variable importance

Final Model:

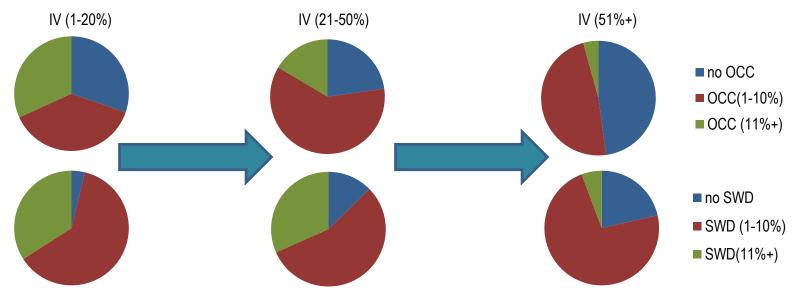
- Positive effect of depth and wetted width
- Negative effect of SWD and high levels of OCC
- Marginal R²: 0.32



Final Model Parameter Estimates

Conclusions

- A simple model including depth, width, overhead canopy coverage, small woody debris, and a covariate for drainage explained 32% of the variation in the total counts of juvenile coho observed at the reach-scale.
- The negative effect of overhead canopy coverage and small woody debris likely reflects the negative association each has with instream vegetation.



- Dropping overhead canopy coverage and small woody debris reduced the variance explained by 3%
 - Categorizing sites by only the most easily obtainable variables, width and depth, is feasible without loss of explanatory power

Tagging Statistics- Meadow Creek

Year	Tags Deployed	Detectable Movement		
		Yes	No	
2011	2,295	675	451	
2012	986	292	155	

Directional Movement

<u>Year</u>	<u>Up</u>	<u>Down</u>	<u>Complex</u>
2011	71 %	25 %	4 %
2012	51 %	34 %	15 %

Directional Movement

<u>Year</u>	<u>Up</u>	<u>Down</u>	<u>Complex</u>
2011	71 %	25 %	4 %
2012	51 %	34 %	15 %